on a new path

## Penn Woodlands, Tylers Green, Forty Green Gomm Valley, Royal Standard of England

Distance: 11 km=6½ miles easy walking

Region: Chilterns Date written: 9-apr-2019 Author: Phegophilos Last update: 11-nov-2023

Refreshments: Forty Green, Penn, Tylers Green

Map: Explorer 172 (Chiltern Hills East) but the maps below should suffice Problems, changes? We depend on your feedback: feedback@fancyfreewalks.org

Public rights are restricted to printing, copying or distributing this document exactly as seen here, complete and without any cutting or editing. See Principles on main webpage.

Green valleys, woodland, historic inns, views, villages, skylarks

## In Brief

This is a walk of great variety in ideal hilly but gentle Chiltern countryside. You will meet every kind of terrain, from green valleys, woodland, horse and sheep pastures, to wide open fields with easy paths and skylarks aplenty.



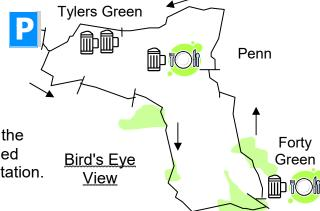
Central to the walk is one of the greatest pubs in the whole of England, the 900-year-old Royal Standard of England. But, be aware that this pub is incredibly popular and you will probably need to book if you want lunch (ring: 01494-673-382, or check their very colourful website). Fortunately, the pub is open every day and serves food all day from noon. There are other opportunities for refreshment, the final village having three pubs (although not all prospering).

?? There is a short nettly patch in section  $\boxed{3}$  which is enough to rule out shorts for some. All the paths are wide and clear (apart from one very brief crossing of a field), so any sensible attire is fine. In summery weather, trainers or walking shoes should be adequate. But after wet conditions, or in winter, there will be some muddy patches making ankle boots essential. Your dog is welcome too.

The walk begins at the **King's Wood** car park off Cock Lane, Tylers Green, near **High Wycombe**, Bucks, www.w3w.co/forgives.articulated.catapult, nearest postcode **HP10 8DS**. For more details, see at the end of this text (→ Getting There).

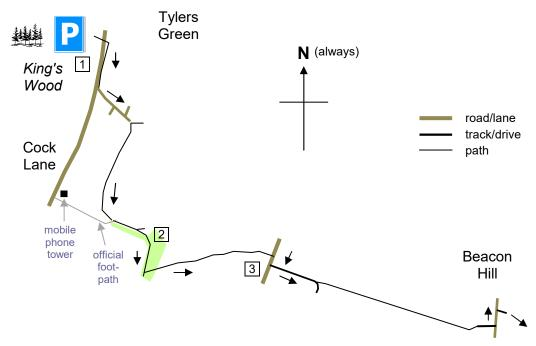


A new possibility is to combine this walk with the Forty Green pub walk, with a 1-km self-guided hop each way to connect with Beaconsfield station.



Page 1

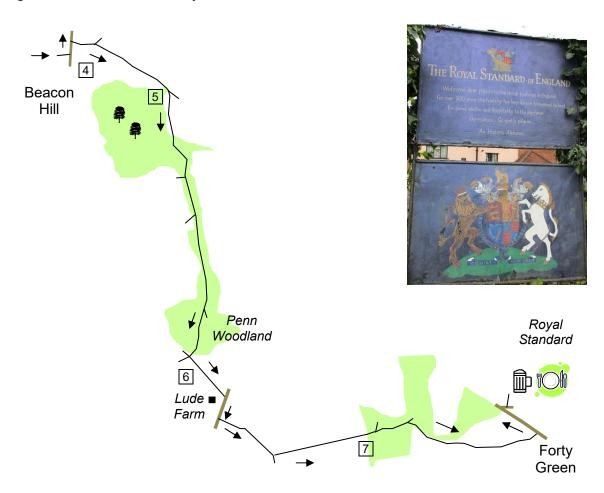
Leg 1: King's Wood to Beacon Hill 13/4 km=1 mile



- 1 From the King's Wood car park, cross the road and turn right on a tarmac path which runs beside the road through trees on the other side. In 100m or so, turn left on a classy residential side road, Ashwells. Proceed to the end of the road and go through the smaller of two gates, out onto a green meadow. (Note: in future years, there may be new houses here: if your way is blocked, go back to the main road, continue till you pass a mobile phone tower and, just after a flight of steps, go left up a bank on a signed footpath, follow the left-hand edge of a field, veer left at the top and go through a modern kissing-gate and straight ahead to join the route at (\*) below.) Ignore a marker post on your left and follow a well-used path at first near the right-hand edge of the meadow and then across the centre, heading for the far end. (As a check: **©** there's a mobile phone tower 100m over to your right.) You have great views over the town of High Wycombe. In the far corner, go through a gap and (\*) continue along the right-hand side of an open meadow.
- As you approach some overhead low-tension wires, fork **right** to go through a modern kissing-gate and follow a path between dense hollies. At the end, turn sharp **left** on a path which runs beside some fenced paddocks on your right, usually with horses grazing. Your path soon runs between high garden fences and finally takes you down steps to a main road. Turn **right** on the road.
- In only 20m, turn **left** on a gravel drive marked as a footpath. Where the drive bends right, leave it by continuing straight ahead through a metal barrier\* onto a straight downhill path. (\*The barrier is nicely bowed to make a seat for a quick pause to admire the view.) Ahead of you is the picturesque Gomm Valley, a patchwork of green meadows an sheep pastures, with views right to the Thames valley. The path descends and rises, taking you through another kissing-gate, followed by a short gravel drive, leading out to a lane

in the pleasant rustic hamlet of Beacon Hill. Turn left on the lane.

Leg 2: Beacon Hill to Forty Green 23/4 km=13/4 miles



- In only 40m, just after a redbrick house, go **right** on a shingle drive marked as a footpath. In 70m you come to a signposted fork by a fence. Take the **right** fork, staying on the drive and joining the Chiltern Way (CW). The Chiltern Way is a very long (12 day) circular walk providing a comprehensive tour of this range of hills. Keep **right** past a white house on a narrow path and down a corridor formed by dark cypresses. A small wooden gate leads to a narrow fenced path between pastures, making a bright contrast to the dusky path. A stile takes you into a large green meadow.
- Avoid the faint path straight ahead and instead follow a footpath along the right-hand edge of the meadow, close to woodland. Where the edge of the meadow curves away left, go right over a stile into the woods. Stay on the main path, shortly passing a deep hollow on your right. The path leads over a stile [May 2020: broken] into a more open area. Ignore a permissive path here on your right. As you approach more woodland ahead, avoid a path that forks off to your right and keep left, going past a broken gate into the wood. After 250m under tall pines you reach a very clear waymarked fork in the path. Take the right fork. This path eventually exits the woods through a modern kissing-gate to a signposted junction of paths with a slanting info tablet describing the Penn Jubilee Woodland.
- Turn **left** here over a stile [2022:care! middle step is very loose], in the direction *Chiltern Way Berkshire Loop (CWBL)* and take a very faint path across the pasture, heading to the left of a large grey barn of Lude Farm. Go over a stile to a road and turn **right**. Opposite the farm entrance, go **left** over a stile and across a small meadow. Go over another stile to meet a

wide farm track coming from your left. Veer **right** onto the track as indicated. Lude Farm was part of the Lude Estate, owned by the old Wessex Godwine family one of which was King Harold who fell in 1066. Tiles were baked here for centuries and the soil here still contains fragments of tiles from an old Roman brick kiln. In 100m, just after passing a hedge, as the main track curves away right, leave the track by forking **left** on another track, downhill, with the hedge on your left. At the bottom, go straight ahead across the centre of a crop field. (The path is normally obvious, depending on the presence or absence of a growing crop – quite short fortunately.) At the far side, go straight ahead over a stile into woodland, still on the CWBL.

7

Immediately ignore a footpath on your left. Follow the winding woodland path for 100m to reach a sloping field. Ignore a footpath left here into the woods and keep straight ahead down the left-hand side of the field. At the top left-hand corner, go over a stile and veer a fraction right to go over a stile in the fence. Keep straight on to cross another stile (ouch!) and continue through a horse pasture to find a modern kissing-gate, leading out to a road in Forty Green. Turn **left** on the road and, in 150m, at the top of a slope, go **right** to be greeted by "England's Oldest Freehouse Pub", *The Royal Standard of England*.



The first Royal Standard of England was a banner depicting a gold dragon, as used in battle by the royal house of Wessex long before the Normans. It was King Charles II who rewarded the pub for supporting his executed father after the Civil War by agreeing to change the name of the pub from "The Ship" to "The Royal Standard of England", the only pub in the country with such an honour. But there was a more human reason: Charles had met his mistresses in the rooms above the pub and was obliged to the landlord. The pub had long served as a refuge from the Vikings and the narrow lanes enabled the tilemakers and cattle drovers to avoid the fees at the Beaconsfield Turnpike on the main road. The pub was also a refuge for highwaymen. One of them, an exroyalist named James Hind, robbed the wealthy Parliamentary appointees (often following a tip-off from the landlord). To fool their pursuers highwaymen would reverse their horseshoes. Hind avoided capture by using circular horseshoes. But he came to a gruesome end. By the early 1700s, most pubs like this one had become sweaty candle-lit dens where whoreing, drinking and gambling went on all night. The sign over the doorway here bears the wellknown legend: "Drunk for a penny, Dead drunk for two pennies, Clean straw for nothing." The inn's trade revived by supplying rail-workers with illegally strong country ale, "Owd Roger" made from an old recipe, eventually sold on to Marstons brewery but still available here today!



The pub is haunted. One is by the ghost of a 12-year-old drummer boy killed by the Roundheads along with some Irish cavaliers. Then there is the ghost who walks through walls. The ghost in the bar, a shadowy figure striding across the bar and then disappearing in the wall next to Edmund Burke's old fireplace may be a traveller accidentally killed by the notorious coach-hijacker, Earl of Barrymore. Most recently in 1944, "Tomahawk Warrior", a US B17 bomber Flying Fortress crashed over the road with the loss of all nine crew members.

The pub is open from 11am daily and has a huge indoor capacity. Booking is essential (see Page 1) for food on Sunday, even in winter. Other days you can usually chance it.

Walkers who are feeling energetic can extend the walk now by an extra 1½ miles by doing the circular **pub walk** in this series centred on the *Royal Standard*.

## Leg 3: Forty Green to Penn Church 2 km=11/4 miles

After your break, going back from the car park, turn **left** just before the main road on a narrow lane which runs beside the pub on your left. Immediately after the pub, turn **left** on a narrow signed footpath. Go through a small wooden gate and along the left-hand side of a long green meadow. When you reach the top, follow a new fence which takes you to a small wooden gate leading into woods.

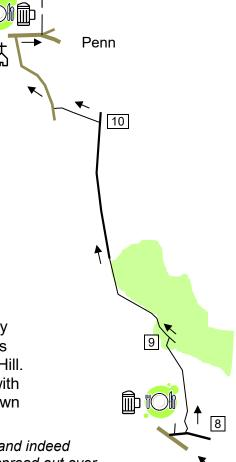


Almost at once, at a T-junction with a marker post, turn **left**. In late spring you will soon be greeted by a show of bluebells. Your path runs along the edge of the wood and soon farm buildings are visible on your left. Ignore a footpath on your left and continue on a long straight track, going through a large open wooden gate (in the rare case when it's closed, there's a small wooden gate on its left).

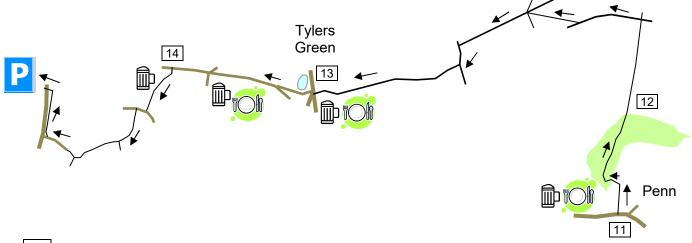
10 Where the second meadow on your left ends, at a 3-way signpost, turn **left** on a narrow path. The path soon runs through woods and discharges to a tarmac lane, Pauls Hill. Turn **right** and follow the lane to reach the main road, with the Holy Trinity Church in Penn on your left and the Crown Inn opposite to your right.

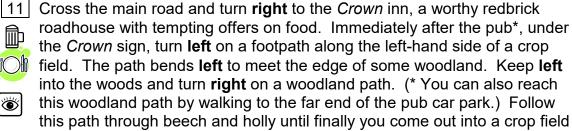
The name "Penn" is Welsh where "pen" means a "hilltop" and indeed there are views here into several counties. The village is spread out over several hamlets. Famous residents include sports presenter Gabby Logan and Karl Popper, the philosopher who wrote on free will, evolution and a philosophy of science versus "pseudo-science". Another resident was Ernest Saunders, jailed in 1990 for manipulating the Guinness share price. He was released early with incurable Alzheimer's disease from which he promptly recovered.

Penn church dates from the late 1100s, with many later additions. William Penn, the Quaker, who founded Pennsylvania, had close connections with this parish. His first wife was living at Tyler End Green in Penn for two years before they were married and he assumed, wrongly, that he was related to the Penn family who owned the church and much of the parish.

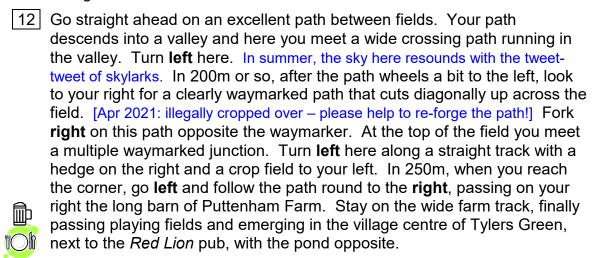


Leg 4: Penn Church to King's Wood 3½ km=2 miles





with great views ahead.



Tylers Green is often linked with Penn next door, but in fact it's in a different parish (Chepping Wycombe). The name refers the roof tile industry, dating from Roman times, which made it so prosperous. One notable feature of the village is its **three** pubs!

After a campaign by locals, the "Red Lion" pub which had been in the doldrums was taken over in April 2019 by a new team: Sean and Lou who also run the "Blackwood Arms" in Burnham Beeches. At the time of writing they had just sorted out the kitchen and this village pub now offers food and drink in its ideal location.

Cross straight over the main road in the direction *Kingswood, Loudwater*, with the pond on your right, a pleasant place to while away a little time observing the ducks and herons. *The village store on your left closes at 5pm on Sunday, 8pm on other days.* At the next junction, on your left is the *Old Queens Head ("OQH")*, a foodie pub. On the other side of the junction is the church. *St Margaret's is a Victorian church built in 1845 by the efforts of local* 



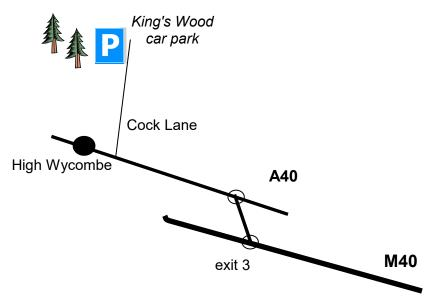


benefactor Philp Rose, usually open to visitors and very pretty inside. Continuing straight ahead, on your left, looking a little the worse for wear, but a nice surprise is Tyler Green's third pub. The Horse and Jockey, which re-opened in April 2019 after three months' closure, is a quiet, friendly ideal local, with a warm fire in winter. At the time of writing they were just about to sort out the kitchen fare. Beer is Marlow plus standards.

Immediately before the *Horse and Jockey*, turn **left** on a track and immediately turn **right** at the road sign for *Glebelands*. Pass to the left of the pub and onto a path between fences. It leads to a superior new housing development. Cross straight over, a fraction right, onto Carter Walk. As the road bends left, keep ahead on a tarmac footpath. As you come out onto open ground (as stated, there may be new houses here by the time you do this walk), veer **right**, heading for an electricity transformer pole, soon passing through the smaller of two gates. (Or, if you did *not* start the walk in the King's Wood car park, keep **left** and rewind this text to just after the blue text in section 1.) Go down this residential road (which may be familiar from your outward journey). At the main road at the bottom, turn **right** using the parallel tarmac path, back to the car park where the walk began.

## Getting there

By car: the King's Wood car park is near the end of **Cock Lane**, between Beaconsfield and High Wycombe, in Buckinghamshire, easily reached from the **A40** trunk road. If coming from the London area, take the M40 motorway and come out at Exit 3 (*High Wycombe East*). Join the A40 as for *High Wycombe* and follow it for 1½ miles through Loudwater until you are approaching High Wycombe. Cock Lane is marked by a small white road sign and a **right** filter with traffic lights. It runs over the railway, single file assisted by lights, and on a narrow road with passing places. The excellent car park is very obvious on the left as you come out of the narrow section into a verdant area.



By train?: see page one.

fancy more free walks? www.fancyfreewalks.org